#### NO FEE DOCUMENT

**GOVERNMENT CODE SECTION 6103** 

**RECORDING REQUESTED BY AND** WHEN RECORDED RETURN TO:


City of Elk Grove Office of the City Clerk 8380 Laguna Palms Way Elk Grove, CA 95758

Sacramento County Recording Craig A Kramer, Clerk/Recorder BOOK 20070315 PAGE 1791 Thursday, MAR 15, 2007 4:09:56 PM Tti Pd \$0.00 Nbr-0004795944 SPM/16/1-13

SPACE ABOVE THIS LINE RESERVED FOR RECORDER'S USE

#### TITLE(S) OF DOCUMENT

**RESOLUTION NO. 2007-48** 



## **RESOLUTION NO. 2007-48**

## A RESOLUTION OF THE CITY COUNCIL OF THE CITY OF ELK GROVE APPROVING THE SETTING ASIDE OF A PORTION OF CITY-OWNED PROPERTY FOR PUBLIC STREET, PEDESTRIAN, LANDSCAPE AND PUBLIC UTILITY PURPOSES OVER LOTS A AND B OF SHELDON PLACE (SUBDIVISION NO. 02-348.00)

WHEREAS, the City of Elk Grove is fee owner of Parcels A and B as shown on the map of Subdivision No. 02-380.00 Sheldon Place filed in Book 346 at Page 1 of Maps, Records of Sacramento County; and

WHEREAS, these parcels are adjacent to East Stockton Boulevard within the confines of the Sheldon Road/State Route 99 Interchange Reconstruction Project that will be constructed as part of the City's Capital Improvement Program; and

**WHEREAS**, the ultimate street width of said East Stockton Boulevard necessitates additional right-of-way and appurtenant easements; and

WHEREAS, the purpose of this document is to set aside a portion of City-owned property for public use as a public road and all uses incident thereto; together with a pedestrian easement and a public utility easement for public utility purposes subject to the City's fee ownership as described herein; and

WHEREAS, said right-of-way and easements have been reviewed by staff.

**NOW, THEREFORE, BE IT RESOLVED** that the City Council of the City of Elk Grove hereby finds as follows:

- a. The portion of the City-owned property set aside would be consistent with and not violate the General Plan and all elements and components thereof;
- b. The public interest will be served by the set aside herein.

**NOW, THEREFORE, BE IT FURTHER RESOLVED AND ORDERED** that this road right-of-way is to be used by the general public at large for public road purposes and all uses incident thereto as described in "Exhibit A-1" and shown on the attached Plat labeled "Exhibit A-2" attached hereto; and

NOW, THEREFORE, BE IT FURTHER RESOLVED AND ORDERED that the easement as described in the legal description labeled "Exhibit B-1" and shown on the attached Plat labeled "Exhibit B-2" attached hereto; and

January 29, 2007 02-0056

## EXHIBIT "A-1"

# LEGAL DESCRIPTION

## EAST STOCKTON BOULEVARD RIGHTS-OF-WAY

All that certain real property situate in the City of Elk Grove, County of Sacramento, State of California, described as follows:

PARCEL 1

All that portion of Lot A, as said lot is shown and so designated on the Final Map of "Sheldon Place", filed in Book 346 of Maps, Page 1, Sacramento County Records, described as follows:

Beginning at the northwesterly corner of said Lot A,

thence from said point of beginning, along the northerly line of said Lot A South 89°24'51" East 3.50 feet;

thence leaving said northerly line South 19°21'33" East 102.57 feet to the southerly line of said Lot A;

thence along the southerly and westerly lines of said Lot A the following two (2) courses:

(1) South 71°00'28" West 3.95 feet and

(2) North 18°59'32" West 103.74 feet to the point of beginning.

Said parcel to be known as East Stockton Boulevard.

PARCEL 2

All that portion of Lot B, as said lot is shown and so designated on the Final Map of "Sheldon Place", filed in Book 346 of Maps, Page 1, Sacramento County Records, described as follows:

Beginning at the southwesterly corner of said Lot B;

thence from said point of beginning, along the westerly and northerly lines of said Lot B the following two (2) courses:

(1) North 18°59'32" West 868.52 feet and

(2) North 71°00'28" East 5.17 feet;

thence leaving said northerly line, southerly along the arc of a non-tangent curve to the left, concave to the east, having a radius of 9,824.34 feet, a central angle of 00°49'27", an arc length of 141.32 feet and being subtended by a

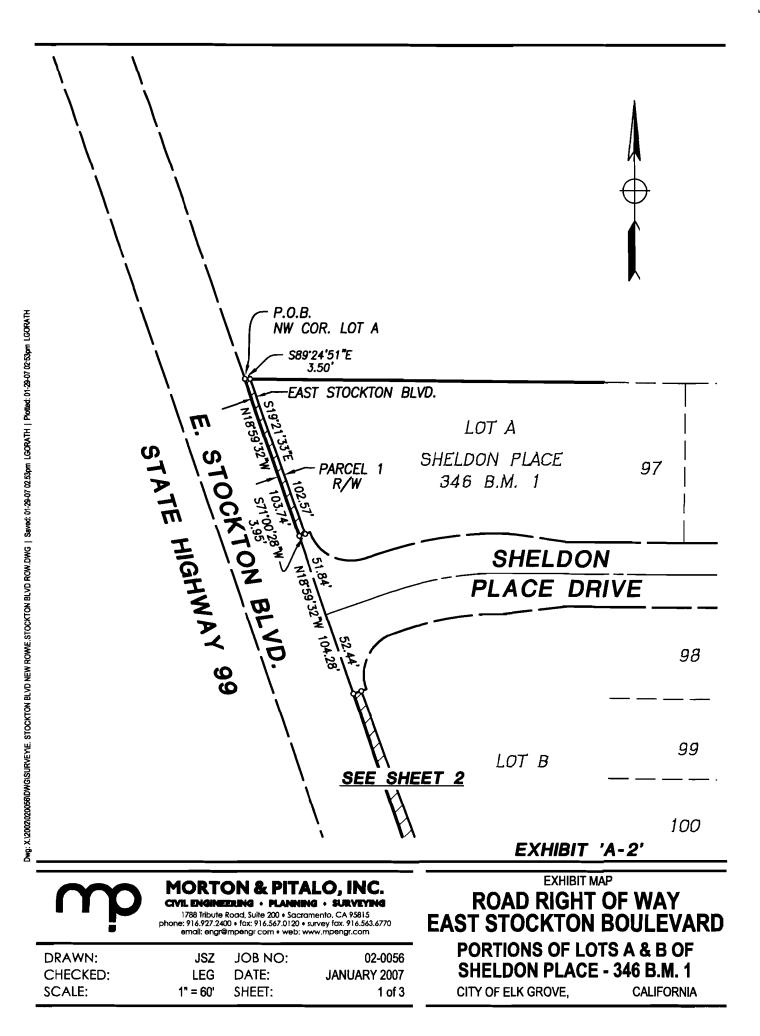
chord bearing South 20°22'28" East 141.32 feet;

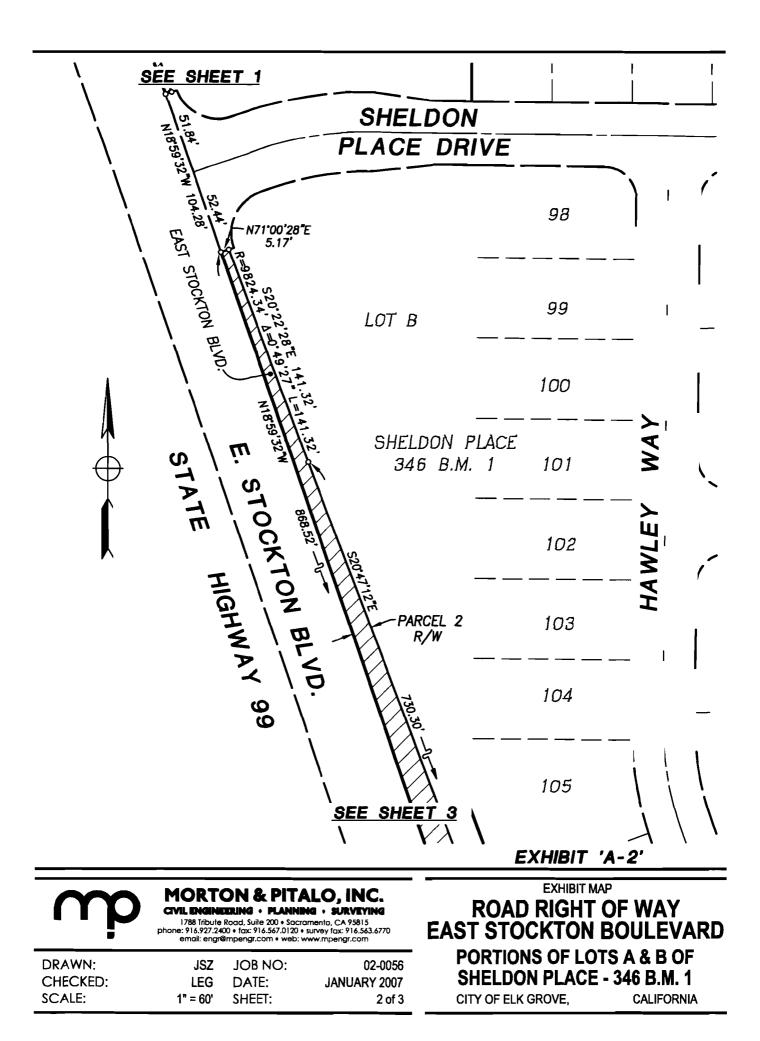
thence South 20°47'12" East 730.30 feet to the southeasterly line of said Lot B; thence along said southeasterly line South 75°55'09" West 31.56 feet to the point of beginning.

Said parcel to be known as East Stockton Boulevard.



X:\2002\020056\docs\E Stockton ROW desc\E Stockton ROW description.doc





VA 1 SEE SHEET 2 105 EAST 106 T STOCKTON BLVD.-107 HAWLE SHEL 346 108 1.DON Ŵ STATE STOCKTON BLVD. G 520° 47'' σ 109 712"E NP 2 HIGHWAY 99 L 15 110 5 111 730.30 868.52 112 LAND **NGEN**E PARCEL Ν ' No. 5908 xp. 12/31/2008 ⋧ 113 CAL L.S. 5908 LARRY GORATH, P.O.B. MOST S'IY COR 2007 S75\*55'09**"**W 31.56' 9 EXHIBIT 'A-2' EXHIBIT MAP **MORTON & PITALO, INC. ROAD RIGHT OF WAY** CIVIL ENGINEERING . PLANNING . SURVEYING 1788 Tribute Road, Suite 200 • Sacramento, CA 95815 e: 916.927.2400 • fax: 916.567.0120 • survey fax 916.563.6770 email: engr@mpengr.com • web; www.mpengr.com EAST STOCKTON BOULEVARD **PORTIONS OF LOTS A & B OF** DRAWN: JSZ JOB NO: 02-0056 SHELDON PLACE - 346 B.M. 1 CHECKED: LEG DATE: **JANUARY 2007** SCALE: 1" = 60' SHEET: 3 of 3 CITY OF ELK GROVE, CALIFORNIA

January 29, 2007 02-0056

# EXHIBIT "B-1"

## LEGAL DESCRIPTION

## PUBLIC UTILITY EASEMENT, PEDESTRIAN AND LANDSCAPE EASEMENT

All that certain real property situate in the City of Elk Grove, County of Sacramento, State of California, described as follows:

PARCEL 1

All that portion of Lot A, as said lot is shown on the Final Map of "Sheldon Place" filed in Book 346 of Maps, Page 1, Sacramento County Records, described as follows:

Beginning at a point on the northerly line of said Lot A from which the northwesterly corner thereof bears North 89°24'51" West 3.50 feet;

thence from said point of beginning, leaving said northerly line South 19°21'33" East 102.57 feet to the southerly line of said Lot A;

thence along said southerly line the following two (2) courses:

(1) North 71°00'28" East 3.36 feet and

(2) southeasterly along the arc of a non-tangent curve to the left, concave to the northeast, having a radius of 27.00 feet, a central angle of 48°36'06", an arc length of 22.90 feet and being subtended by a chord bearing South 43°39'29" East 22.22 feet;

thence leaving said southerly line North 19°21'33" West 118.31 feet to the above-mention northerly line of Lot A;

thence along said northerly line North 89°24'51" West 13.30 feet to the point of beginning.

#### PARCEL 2

All that portion of Lot B, as said lot is shown on the Final Map of "Sheldon Place" filed in Book 346 of Maps, Page 1, Sacramento County Records, described as follows:

Beginning at a point on the southeasterly line of said Lot B from which the southwesterly corner thereof bears South 75°55'09" West 31.56 feet;

thence from said point of beginning, North 20°47'12" West 730.30 feet;

thence northerly along the arc of a tangent curve to the right, concave to the

east, having a radius of 9,824.34 feet, a central angle of 00°49'27", an arc length of 141.32 feet and being subtended by a chord bearing North 20°22'28" West 141.32 feet to the northerly line of said Lot B;

thence along said northerly line the following two (2) courses:

(1) North 71°00'28" East 3.35 feet and

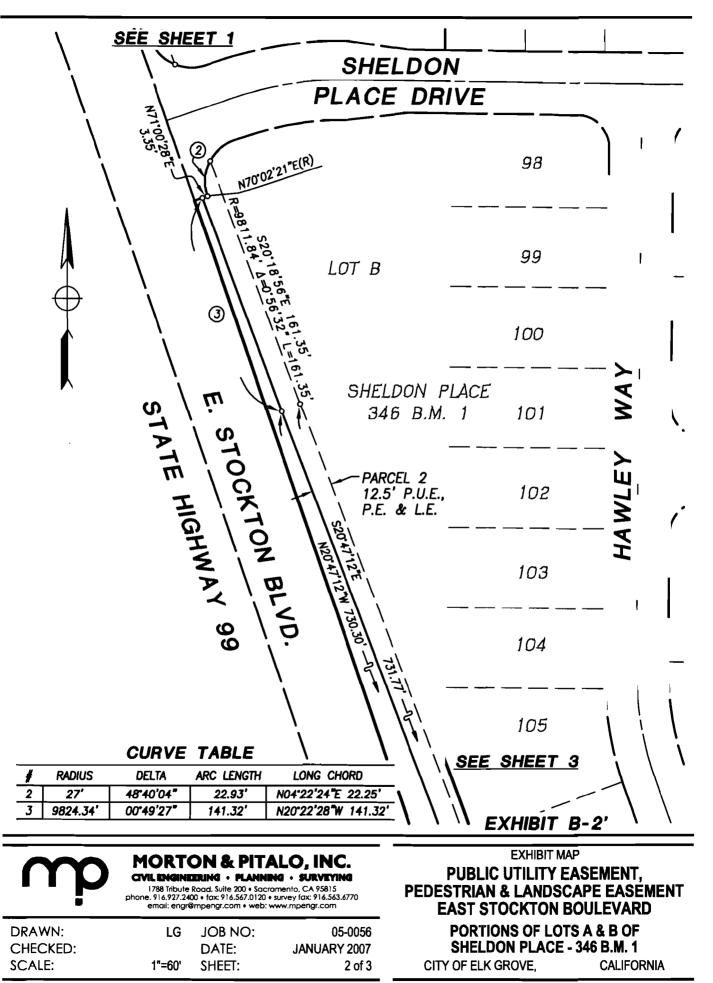
(2) northerly along the arc of a non-tangent curve to the right, concave to the east, having a radius of 27.00 feet, a central angle of 48°40'04", an arc length of 22.93 feet and being subtended by a chord bearing North 04°22'24" East 22.25 feet;

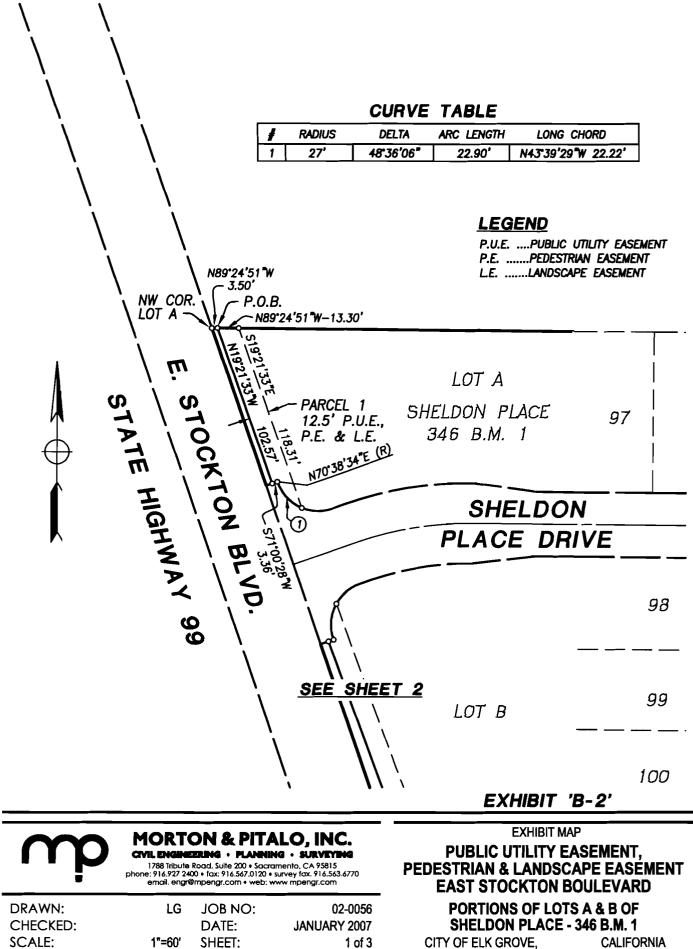
thence leaving said northerly line, southerly along the arc of a non-tangent curve to the left, concave to the east, having a radius of 9,811.84 feet, a central angle of 00°56'32", an arc length of 161.35 feet and being subtended by a chord bearing South 20°18'57" East 161.35 feet;

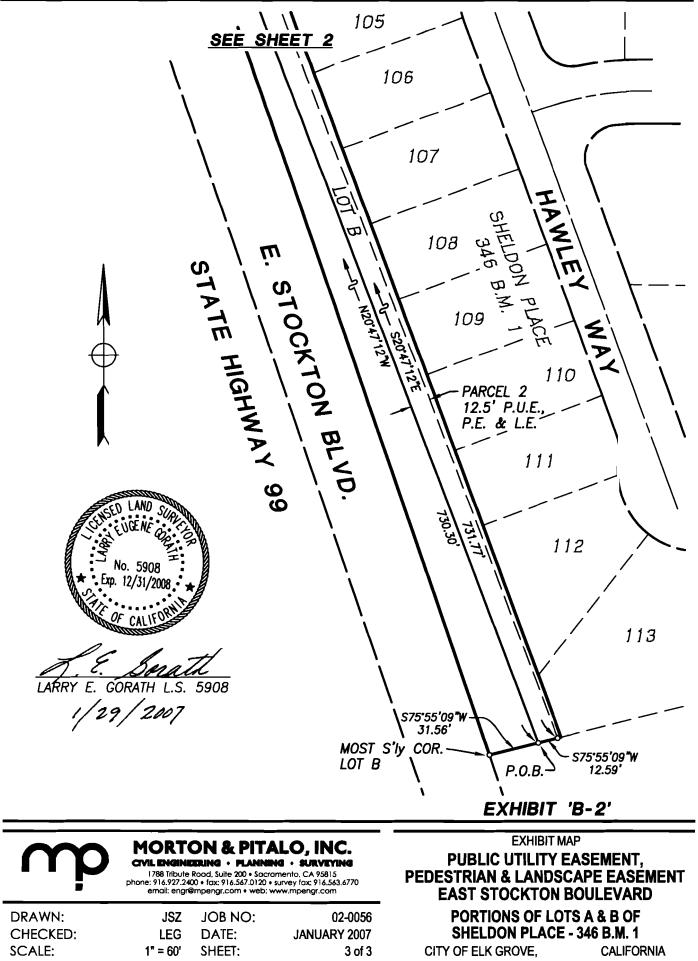
thence South 20°47'12" East 731.77 feet to the above-mentioned southeasterly line of Lot B;

thence along said southeasterly line South 75°55'09" West 12.59 feet to the point of beginning.










## CERTIFICATION **ELK GROVE CITY COUNCIL RESOLUTION NO. 2007-48**

STATE OF CALIFORNIA **COUNTY OF SACRAMENTO** SS CITY OF ELK GROVE

I, Peggy E. Jackson, City Clerk of the City of Elk Grove, California, do hereby certify that the foregoing resolution was duly introduced, approved, and adopted by the City Council of the City of Elk Grove at a regular meeting of said Council held on February 28, 2007 by the following vote:

- AYES : COUNCILMEMBERS: Cooper, Leary, Davis, Scherman
- NOES: COUNCILMEMBERS: None
- ABSTAIN : COUNCILMEMBERS: None
- ABSENT: COUNCILMEMBERS: Hume



E! Jackson, City Clerk Peaat City of Elk Grove, California